Indoor positioning using cellular network and relay node for wearables

Sreelakshmi Gollapudi, Lalit Kumar Pathak, Tushar Vrind, Diwakar Sharma, Samir Kumar Mishra Samsung Semiconductiors India R&D Centre

Samsung Electronics

Bangalore, India

Abstract— One of the key requirements in public safety domain is to know the exact location of user or wearable device. There are a plethora of Internet of Things (IoT) based wearable devices which are getting used for geo-fencing and for alerting with position coordinates, but detection of indoor positioning is less accurate when is in basement/deep indoor. In Release 13, 3GPP defines architecture and solution to get near about indoor positioning using macro and small cells if GPS coordinates are not available. However, as the cells cover quite a big area, to improve the accuracy adding more small cells is a deployment challenge. Narrow Band IoT (NB-IoT) is a new specification proposed for IoT devices. One of the key proposition is to improve the coverage by 20dB to cater to basement/indoor. In this research work, we present our effort to use the NB-IoT nodes along with Device to Device (D2D) (relay based) technologies to get more accurate location by developing an algorithm to localize coarse and fine level proximity.

Keywords—3GPP, Narrow Band IoT, Device to Device Communication

I. INTRODUCTION

As Per United States (US) Federal Communications Commission (FCC) the majority of wireless calls are now made indoors; and the majority of calls to 911 are from wireless phones. Traditional location accuracy technologies such as Global navigation satellite systems (GNSS) or Global Positioning System (GPS) are generally not suitable to establish indoor locations due to challenges of microwaves attenuation and scattering by roofs, walls and other objects. According to [1], FCC adopted an order on January 29th, 2015 in which, all carrier providers must provide location coordinates (x/y) within 50 meters, for the 40% of wireless 911 calls within 2 years and for 80% of wireless 911 calls within 6 years. Indoor position accuracy is very critical in public/children/women safety and emergency services.

An indoor positioning system (IPS) which locates people or objects inside building using radio waves, magnetic fields, acoustic signals or other sensory information collected by mobile devices should meet this new FCC requirement. This new requirement of the US FCC Enhanced 911 capability triggered 3GPP Release-13 study Item [2] for evaluating the performance of existing positioning methods and comparing with proposed enhancements for indoor positioning with in E-UTRA and UTRA.

Observed Time Difference of Arrival (OTDOA) and Enhanced Cell ID (E-CID) mechanisms are the Pre Release-13 positioning methods.

Observed Time Difference of Arrival (OTDOA) is a Location based service, in which User Equipment (UE) measures the observed time difference of arrival from neighboring base stations to serving base station, which is used by network (NW) entity to calculate the position of UE. In LTE Positioning Reference Signal (PRS) is specifically introduced for this purpose. The measured time difference of arrival from serving to neighboring base stations is called Reference Signal Time Difference (RSTD) is reported to NW. NW based on the positions of base stations and received RSTD calculates the position of UE. Reference [3] provides details of OTDOA in LTE.

Enhance Cell Id (E-CID) is a feature introduced in 3GPP Rel-9[4], in which Reference Signal Received Power (RSRP), Timing Advance, Round Trip Time (RTT) and Angle of Arrival from serving and neighbor cells are used to calculate the position of UE.

As part of 3GPP study Item [2] for 3GPP Release-13, Device to Device (D2D) aided positioning mechanism is considered for evaluation purpose. D2D is a mechanism in which direct communication between mobiles is enabled without going through base station or core network. First it has been introduced in 3GPP, Rel-12[5] for public safety purposes in out of service areas during disasters like earth quake etc. Now it is getting enhanced for positioning purposes.

RAT independent positioning methods such as Terrestrial Beacon System (TBS), Wi-Fi/BT and Barometer sensing are considered in study Item [2] for working along with 3GPP positioning methods to improve the indoor location accuracy.

TBS consists of a network of ground-based transmitters, broadcasting signals only for positioning purposes. The measured strength of broadcasting signals values are used for locating the device coordinates.

In Wi-Fi based solution the User Equipment (UE) measured values such as RSSI of Wi-Fi will be used for positioning purposes.

In Blue tooth solution (BT), Blue tooth Low energy (BT-LE) beacons will be broadcasting signals with low power, and the target device which is in proximity can get the beacon ID and using the data base query, location of the device can be determined.

Barometers are good at detecting the altitude; with barometer sensing method vertical positioning accuracy will be improved.

3GPP Release-13 study Item [2] proposed enhancements are tabulated in the following Table 1.

Table 1: Proposed Enhancements for Positioning

| Existing | Proposed Enhancements or New proposals |
|--------------|---|
| OTDOA | More dense PRS in time domain |
| | PRS transmission enhancements for |
| | the same Physical Cell Identity (PCI) |
| | case |
| | PRS or PRS-like transmission in un- |
| | license band |
| | Cell Specific Reference Signal (CRS) |
| | together with PRS for RSTD |
| | measurement |
| | Elevation Beamforming/Full |
| | Dimension MIMO based positioning |
| | enhancement |
| | • Enhanced RSTD measurements |
| | Reduce RSTD quantization error |
| | Measurement performance enhancements under Wide-band PRS |
| | etc |
| | etc |
| E-CID | Network solution based on the UL |
| | component |
| | Using Cell Specific Reference Signal |
| | (CRS) muting to differentiate among |
| | Transmission Point (TP)s |
| | Using Channel State Information |
| | (CSI)-Reference Signal Received |
| | Power (RSRP) measurements to |
| | determine the TP transmitting CRS |
| | used for the UE Rx-Tx |
| | • Using CSI-RS for UE Rx-Tx etc. |
| UE Rx-TX | Enhancement of UE Rx-TX |
| measurement | measurement over multiple cells. |
| with one | Example, in the case of Dual |
| serving cell | connectivity Rx-TX measurement is |
| | done for both serving cells. |
| RAT | Interworking RAT Independent |
| Independent | Positioning mechanisms along with |
| positioning | 3GPP was proposed. |
| D2D | D2D Assisted Positioning techniques |
| | like proximity detection, trilateration |
| | or multilateration are proposed. |
| | Proximity detection has shown |
| | improvement in vertical accuracy. |

Based on the literature survey we can say that the current state of art suffer the accuracy in the positioning when object is in deep coverage area even with all these proposed enhancements. The 3GPP technology, Narrow Band Internet of Things (NB-IoT) introduced as part of [6] might be useful in addressing the deep coverage area problem. NB-IoT is a narrow band system that has been introduced to provide low-cost, low-power, wide-area cellular connectivity for the Internet of Things. NB-IoT is based on Long Term Evolution (LTE) technology, supports most LTE functionalities though with essential simplifications to reduce device complexity. Further optimizations to increase

coverage, reduce overhead and reduce power consumption while increasing capacity have been introduced as well. The design objectives of NB-IoT include low-complexity devices, *high coverage* (20dB), long device battery life, and massive capacity.

In [7] performance of various IPS methods are evaluated and as per which, the particle filter is the best optimal method and Kalman filter is the second best method for positioning. Kalman filter is best suited for linear Gaussian environment. The study in [8] presents a deeper study of unscented Kalman filter and particle filter. The study in [9] presents a detailed system modelling for positioning, tracking, and navigation.

In this research work, to best of our knowledge, first time attempt is made to improve the accuracy of indoor position by applying the existing algorithms of IPS (particle filter) with add-on framework of NB-IoT (by utilizing the high coverage aspect of NB-IoT) and employing the relay based mechanism (LTE D2D) to get coarse and fine level proximity. D2D relay mechanism helps in the identifying the target device where target device is not in the coverage of NB-IoT or Macro cell. In the scenario, where NB-IoT coverage is available, D2D relay mechanism improves the accuracy of position coordinates.

Rest of the paper is organized in below format. Section II talks proposed model, section III talks about proposed schemes, section IV talks about simulation results and section V about Conclusion and Future work. References are provided at the end.

II. SYSTEM MODEL

Our study addresses the problem related to the position of Indoor device "target node" which is NB-IoT and D2D capable. Three scenarios 1a), 1b) and 1c) are considered

- 1a) Target device has a weak connection with NB-IoT cell and no connection with LTE macro cell as shown in Figure 1.
- 1b) Target device has no connection with NB-IoT and LTE macro cell as shown in Figure 2.
- 1c) Target device has direct connection with LTE Macro cells as shown in Figure 3.

NB-IoT is a promising technology for indoor positioning with 20dB coverage extension, but due to a large cell radius; it leaves scope for inaccuracies in positioning at least with Time of Arrival (TOA), OTDOA, and Angle of Arrival (AOA) based method where actual propagation of reference signal is higher than the line of sight (LOS) path.

In this mechanism target device has LTE D2D nodes around it to enable relay positioning and coarse position calculation from NB-IoT cells. In Figure 1, OTDOA based method is considered to measure the position of relay nodes (using LTE macro and small cells) [2] and hierarchically use it to measure the position of target node using these relay nodes and NB-IoT cell.

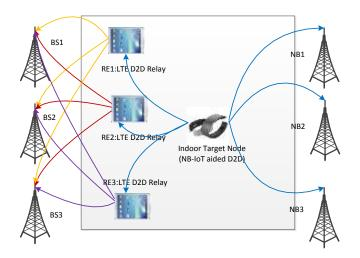


Figure.1 In the coverage area of NB-IoT and D2D relays

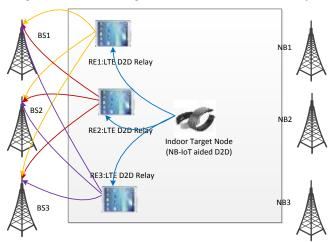


Figure.2 In the coverage area of only D2D relays

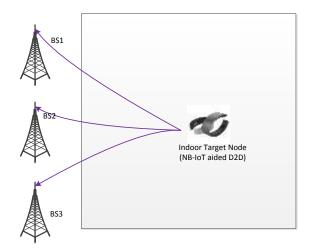


Figure.3 In the coverage area of LTE Macro cell

In scenario 1a, OTDOA measurement based scheme, the hyperbolic equation has been set up and solved using joint least-square-based iterative method and Taylor series expansion for each relay node. Taylor series expansion method is an iterative method that starts with an initial guess of the condition that is close to the true solution to avoid local minima and subsequently improves the estimate at

each step by determining the local linear least-squares .Convergence of steepest descent method is fast when the initial guess is far from the true solution and Taylor expansion perform well when we are close to true solution [10]. This scheme used both Taylor expansion and steepest decent method to leverage the benefits of both methods.

In scenario 1b, also, the above-mentioned scheme is used to find the positioning of target node, however, in this proposal, NB-IoT target node is not under cell coverage and completely depends upon the positioning reference point as relay node.

III. PROPOSED SCHEMES

Consider deployment as shown in Fig. 1, 2, or 3, where set of NB-IoT cells, Nb = $\{NB^1 \dots NB^i\}$, set of 3GPP LTE macro or small cells $Bs = \{BS^1 \dots BS^j\}$ and set of relay nodes Re = $\{Re^1 \dots Re^k\}$ are considered to calculate location of the target node.

For 3GPP LTE small or macro cells Positioning Reference Signal (PRS) is used to get the relay node positions by applying OTDOA algorithm [1]. As there is no PRS available for NB-IoT and LTE D2D system, NB-IoT reference signal and D2D discovery signals are considered to calculate Reference Signal Time Difference (RSTD) measurements for OTDOA.

The below pseudo code briefly describes the proposed algorithm, which is elaborated as well in following text.

Algorithm 1: Indoor Positioning Algorithm

Step 1 Input: V = Bs, positions of elements of V, N = |V|

Output: Location of relay node

METHOD

For each Relay Node

- Compute delay from each element of V to relay node
- Correlate the received reference signal from each element of V with 2. locally generate reference signal.
- Estimate arrival time of signal from each element of V at the relay node as position of the correlation peak.
- Estimate time difference of arrival at relay node for each pair of elements of V as the intersection of circles generated with the elements in the pair as center. (Radius of circle = speed of light * time difference of arrival)
- Generate hyperbolas of constant delay difference using various
- possible radii which intersects at the relay node location Find the intersection point of hyperbolas using steepest descent.
- After each measurement, update the intersection point using Taylor series expansion.

END

Step 2

Input: $V = Re \cup Nb$ (for scenario 1a) or V = Re (for scenario 1b), N = |V|

Output: Location of the indoor target node

Run Step 1 with updated input set V and get indoor target node location.

Let's assume X_i, Y_i are coordinate of V_i node, R^i is the distance between V_i and target node and (x,y) are the coordinates of target node. $R^{i,1}$ is the value of range difference between node V_i and node V_1 (first reference node), which should be a constant on hyperbolic curve.

$$R^{i,1} = c (t_i - t_1) = c \Delta \tau_i = R^i R^1$$
 (1)

To find the solution we need to start with an initial guess of target location (x_0, y_0) and declining $\theta(x, y)$ in the direction of steepest descent until we reach minima of $\theta(x, y)$ to get

the solution [5].
$$\theta(x,y) = \sum_{i=1}^{N} [\emptyset_i(x,y)]^2$$
 (2)

$$f_i(x, y) =$$

$$\sqrt{(X_{i+1} - x)^2 + (Y_{i+1} - y)^2} - \sqrt{(X_1 - x)^2 + (Y_1 - y)^2}$$
 (4) Let \hat{t}_i be the corresponding time of arrival at V_i

$$f_i(x, y) = \hat{d}_{i+1,1} + \varepsilon_{i+1,1}$$
 (5)

 $f_i(x,y) = \hat{d}_{i+1,1} + \varepsilon_{i+1,1}$ (5) Where $\hat{d}_{i+1,1} = c(\hat{t}_{i+1} - \hat{t}_1)$ and $\varepsilon_{i+1,1}$ is the range differences estimation error with covariance R.

Now, new (x_1, y_1) (based on steepest descent) can be updated using Taylor series expansion to improve the accuracy of target node [5].

$$f_i(\mathbf{x}_1, \mathbf{y}_1) + a_{i,1}\delta_x + a_{i,2}\delta_y = \hat{d}_{i+1,1} + \varepsilon_{i+1,1}$$
 (6)

Here, δ is weighted least square [5] as mentioned below $\delta = [A^T R^{-1} A]^{-1} A^T R^{-1} D$ (7)

$$\delta = [A^{T} R^{-1} A]^{-1} A^{T} R^{-1} D$$

$$\delta = [\delta_{x} \delta_{y}], A = \begin{bmatrix} a_{1,1} & a_{1,2} \\ a_{N-1,1} & a_{N-1,2} \end{bmatrix}, D = \begin{bmatrix} \hat{d}_{2,1} - f_{1,0} \\ \hat{d}_{N,1} - f_{N-1,0} \end{bmatrix}$$

R is the covariance matrix of the estimated observed time difference of arrival.

IV. SIMULATION AND RESULTS

The simulation environment and results are captured in Table 2 and Table 3

Table 2: Simulation environment

| No of LTE base station - Bs | 3 |
|---------------------------------|---|
| No of NB-IoT base station -Nb | 3 |
| Relay Node (LTED2D device) - Re | 3 |
| Target Node -Tn | 1 |

Table 3: Result-error in position coordinates detection

| | Bs (Macro | Nb (NB- | Nb and Re | Re (Only |
|-----------|-----------|------------|------------|----------|
| | cells) | IoT Cells) | (NB-IoT + | D2D |
| | • | | D2D Relays | Relays) |
| XX(meter) | 1.1 | 4.3 | 2.2 | 2.35 |
| YY(meter) | 0.4482 | 1.75 | 1.01 | 1.21 |

In scenario 1a, it has been found that error increased with only NB-IoT cells (reference signals no PRS) due to large cells site. NB-IoT cells coupled with relay nodes improve the accuracy in position from (4.3, 1.75) to (2.2, 1.01).

In scenario 1b, simulation results show more inaccuracies as compare to 1a, due to the absence of NB-IoT nodes.

CONCLUSION AND FUTURE WORK

In this paper, the indoor positioning of the target node (NB-IoT and D2D capable) using NB-IoT and LTE-D2D relay nodes is proposed and studied. While proposed method (Taylor expansion and steepest descent method: forced non-linearization) enables indoor positioning for the weak or isolated node, at the same time, relay node positioning inaccuracies have been propagated to target node resulting errors in the position coordinates of the target node. This inaccuracy can be addressed by choosing best LTE-D2D relay nodes while calculating positioning for the target node. Our future work involves usage of unscented particle filters to mitigate the inaccuracy caused due to the LTE D2D relay mechanism and mobility aspects.

REFERENCES

[1] https://docs.fcc.gov/public/attachments/FCC-15-9A1.pdf [2] 3GPP, TR 37.857- Study on indoor positioning enhancements for UTRA and LTE Release 13

[3]http://www.rfwireless-world.com/Terminology/OTDOAbasics-and-OTDOA-working-in-LTE.html

[4]http://www.rohde-schwarz-

wireless.com/documents/LTELBSWhitePaper_RohdeSchwa

[5]http://d2d-4-5g.gforge.inria.fr/Workshop-

June2016/slides/Overview_LTE_D2D.pdf

[6]RP-151621, NB-IOT, QualComm, 3GPP TSG RAN Meeting #69, Phoenix, USA, Sep. 14 - 16, 2015

- [7] Lepaski, Novel Methods for Personal Indoor Positioning. ISBN (electronic: 978-952-15-3612-0) Tampere university [8]Eric wan, "The unscented kalman filter" https://www.seas.harvard.edu/courses/cs281/papers/unscent ed.pdf
- [9] Gustafsson, Particle Filters for Positioning, Navigation, and Tracking. IEEE Transactions on Signal Processing, Feb 2002
- [10] Agassi Melikov, Cellular networks positioning performance analysis reliability. InTech 2011 ISBN-13: 9789533072463